

Unit 35 55-59 Norman Street PEAKHURST

Information Memorandum | For Sale





Contents




Executive Summary	
The Asset	
- Description	
- Outgoings	
- Tenancy Schedule	
Strata Plan	8
Location	12
Planning Details	
- Key Planning Contacts	
Planning Controls	17
Comparable Sales	
Sales Information	
- Contract for Sale	
- Open for Inspection	
- Contact Details	
Disclaimer	23

Executive Summary

Address	Unit 35/55-59 Norman Street, Peakhurst NSW 2210
Legal Description	Lot 51 SP68994
Property Type	Strata Warehouse Unit
Strata Area*	Ground Floor: 136m² Office: 69m² Total: 205m²
Parking*	3 car spaces
LGA	Georges River Council
Zoning	E4 – General Industrial under Georges River Local Environmental Plan 2021
Occupancy	Tenanted Investment
Outgoings*	\$6,858.56 pa
Open for Inspection	Private Appointment
Selling Agents	Jackson Chambers Sales & Leasing Consultant M: 0476 001 048 T: 9546 3555 E: jacksonc@commercial.net.au Ryan McMahon Sales & Leasing Associate Director M: 0429 228 460 T: 9546 3555 E: ryanm@commercial.net.au

^{*}Approximate





The Asset



Description

CPG are pleased to present to the market for sale this modern street facing 205m²* warehouse unit with high internal clearance. Centrally located within the tightly held Peakhurst industrial district, only a short distance to King Georges Road, the M5 & M8 Motorways, and Sydney Airport.

Property Highlights

- 136m^{2*} ground floor warehouse and showroom
- 69m2* air-conditioned office
- Current rental income of \$39,000 pa Gross + GST
- Monthly tenancy offering flexibility of lease term and no GST payable on sale
- Kitchenette and bathroom amenities
- 3 phase power
- 3 allocated car spaces
- Ability to split warehouse and office with different accesses

Outgoings

Council Rates*	\$1,160.00 pa
Water Rates*	\$715.20 pa
Strata Levies*	\$4,983.36 pa
Land Tax (Based on UCV of \$224,710.00)	Nil
TOTAL*	\$6,858.56 pa

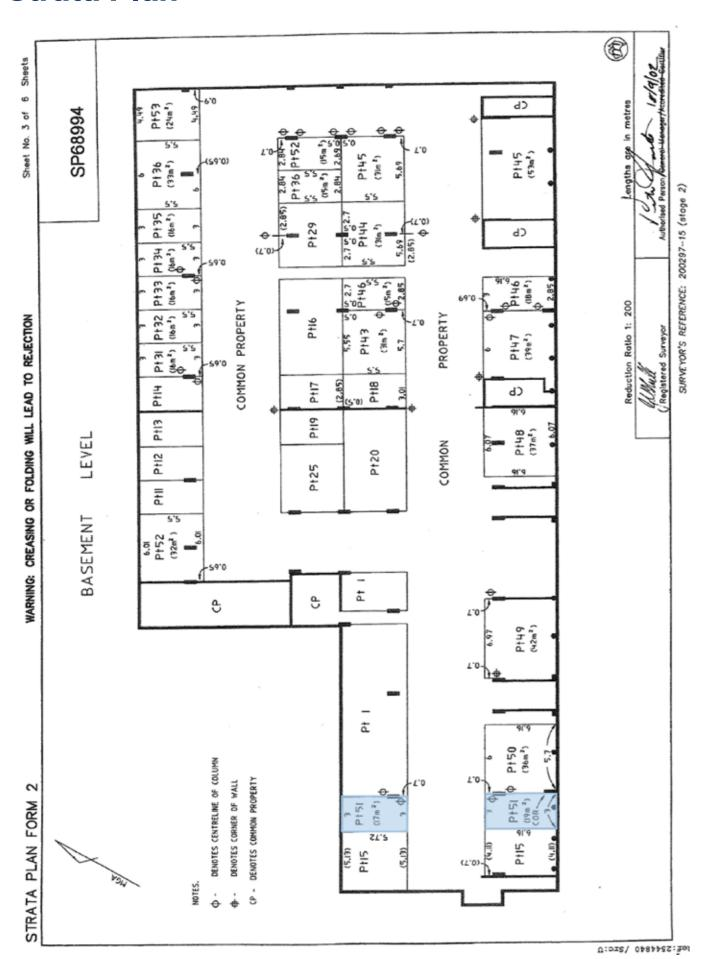
Tenancy Schedule

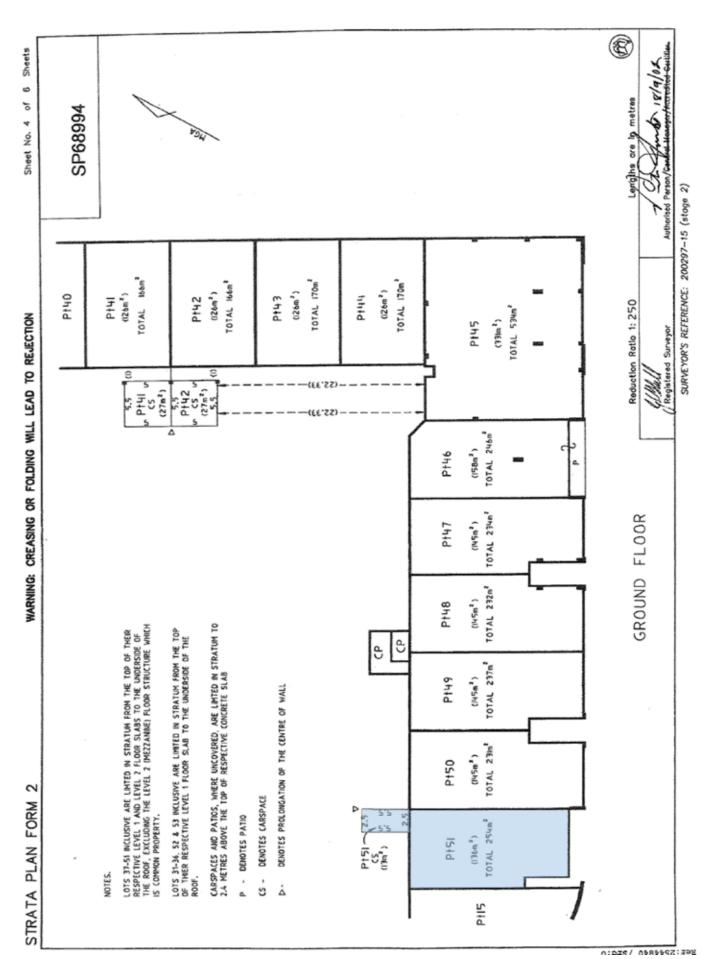
Tenant CBS Complete Building Solutions Pty Ltd Annual Rental \$39,000.00 pa Gross + GST Outgoings Recoverable Water Usage Term Month to Month Expiry 14th October 2022 Option Nil Increases Market Review Bond \$6,066.67		
Outgoings RecoverableWater UsageTermMonth to MonthExpiry14th October 2022OptionNilIncreasesMarket Review	Tenant	CBS Complete Building Solutions Pty Ltd
Term Month to Month Expiry 14th October 2022 Option Nil Increases Market Review	Annual Rental	\$39,000.00 pa Gross + GST
Expiry 14th October 2022 Option Nil Increases Market Review	Outgoings Recoverable	Water Usage
Option Nil Increases Market Review	Term	Month to Month
Increases Market Review	Expiry	14th October 2022
	Option	Nil
Bond \$6,066.67	Increases	Market Review
	Bond	\$6,066.67

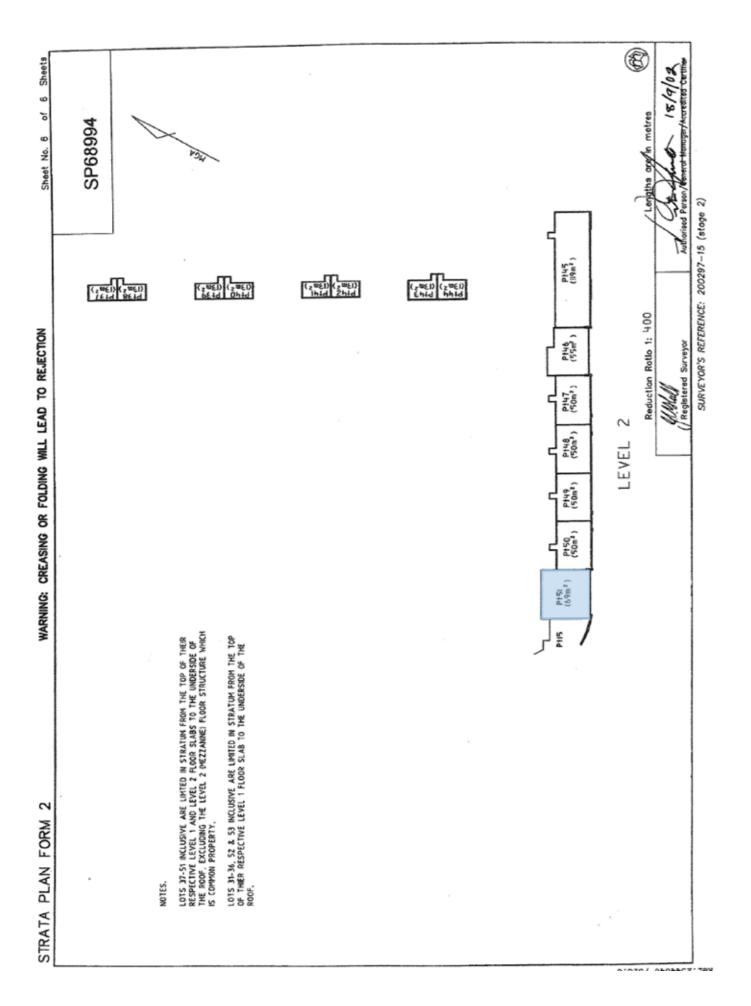
^{*}Approximate

Strata Plan











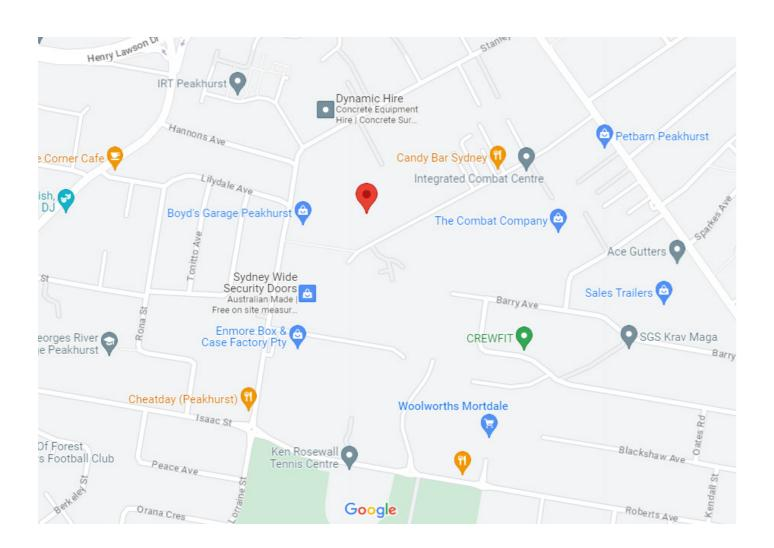
Location

Peakhurst is a suburb in southern Sydney, located 21 kilometres south-west of the Sydney central business district. Peakhurst is in the local government area of the Georges River Council.


Peakhurst has a western border on Salt Pan Creek, on the Georges River. Peakhurst Heights is a separate suburb to the south, which is bordered by Boggywell Creek and Lime Kiln Bay, on the Georges River. Peakhurst Heights is sometimes still considered to be part of 'Peakhurst' by some residents of the area.

Peakhurst's commercial centres are predominantly located along Forest Road and Boundary Road. Various retail shops, restaurants and cafes are located near the Peakhurst Inn Hotel on Forest Road. The hotel contains a pub and drive-through bottle shop. Peakhurst also contains a sizeable industrial area mainly on and around Boundary Road.

Source: Wikipedia and Google Maps













Information Memorandum | Unit 35/55-59 Norman Street, Peakhurst

Planning Details



E4 – General Industrial under Georges River Local Environmental Plan 2021

1 Objectives of zone

- To provide a range of industrial, warehouse, logistics and related land uses.
- To ensure the efficient and viable use of land for industrial uses.
- · To minimise any adverse effect of industry on other land uses.
- · To encourage employment opportunities.
- To enable limited non-industrial land uses that provide facilities and services to meet the needs of businesses and workers.
- To encourage a range of uses that support the repair, reuse, recycling, remanufacturing and reprocessing of waste.

2 Permitted without consent

NIII

3 Permitted with consent

Agricultural produce industries; Depots; Freight transport facilities; Funeral homes; Garden centres; General industries; Goods repair and reuse premises; Hardware and building supplies; Industrial retail outlets; Industrial training facilities; Light industries; Local distribution premises; Neighbourhood shops; Oyster aquaculture; Take away food and drink premises; Tank-based aquaculture; Warehouse or distribution centres; Any other development not specified in item 2 or 4.

4 Prohibited

Agriculture; Air transport facilities; Airstrips; Amusement centres; Boat launching ramps; Boat sheds; Business premises; Camping grounds; Caravan parks; Cellar door premises; Cemeteries; Charter and tourism boating facilities; Community facilities; Correctional centres; Early education and care facilities; Eco-tourist facilities; Educational establishments; Entertainment facilities; Exhibition homes; Exhibition villages; Extractive industries; Farm buildings; Forestry; Function centres; Health services facilities; Heavy industrial storage establishments; Heavy industries; Helipads; Highway service centres; Home businesses; Home occupations; Home occupations (sex services); Jetties; Marinas; Mooring pens; Moorings; Office premises; Open cut mining; Port facilities; Pubs; Recreation facilities (major); Registered clubs; Residential accommodation; Respite day care centres; Roadside stalls; Rural industries; Shops; Small bars; Specialised retail premises; Tourist and visitor accommodation; Water recreation structures.

Key Planning Contacts

COUNCIL: Georges River Council

TELEPHONE: 9330 6400

EMAIL: mail@georgesriver.nsw.gov.au

WEBSITE: www.georgesriver.nsw.gov.au

POSTAL ADDRESS:

PO Box 205

Hurstville BC NSW 148

STREET ADDRESS:

Georges River Civic Centre

Planning Controls



Zoning

Zone E4 - General Industrial



Height of Building


16m




Floor Space Ratio

1:1







Comparable Sales

Unit 9/49-51 Stanley Street, Peakhurst

SALE PRICE: \$1,480,000.00 SALE DATE: January 2023 STRATA AREA: 191m²

RATE ON STRATA: \$7,748.00/m²

PARKING: 3 car spaces



Unit 9/59-69 Halstead Street, South Hurstville

SALE PRICE: \$1,510,000.00 SALE DATE: October 2022 STRATA AREA: 191m²

RATE ON STRATA: \$7,905.00/m²

PARKING: 3 car spaces



Unit 33/59-69 Halstead Street, South Hurstville

SALE PRICE: \$765,000.00 SALE DATE: June 2022 STRATA AREA: 103m²

RATE ON STRATA: \$7,427.00/m²

PARKING: 2 car spaces



Unit 3/87-89 Boundary Road, Peakhurst

SALE PRICE: \$1,125,000.00 SALE DATE: April 2022 STRATA AREA: 148m²

RATE ON STRATA: \$7,601.00/m²

PARKING: 1 car space



Sales Information



Contract for Sale

Copies of the sale contract are available by contacting the selling agents.

Open for Inspection

Private Appointment


Contact

Jackson Chambers

Sales & Leasing Consultant M: 0476 001 048 T: 9546 3555 E: jacksonc@commercial.net.au

Ryan McMahon

Sales & Leasing Associate Director M: 0429 228 460 T: 9546 3555 E: ryanm@commercial.net.au





Disclaimer



This document has been prepared by Commercial Property Group for its client or potential client. It is provided on a confidential basis and is not to be distributed or reproduced in whole or in part without the prior written consent of Commercial Property Group. The information contained in this document is intended as a guide only, does not constitute advice and does not constitute any offer or contract, including for sale or otherwise.

All financial and marketing information, results of enquiries and assumptions and any other matters contained in this document ("information") are based on figures and information provided to Commercial Property Group by third parties and have not been independently verified by Commercial Property Group.

Users should not rely on this information as a statement or representation of fact and must make their own enquiries to verify and satisfy themselves of all aspects of such information, including without limitation, any potential or actual income, rentals, dimensions, areas and permits. If any part of the information is found to be inaccurate or incomplete, this document may not be suitable for its intended use or purpose and in such situation: Commercial Property Group should be notified and given an opportunity to correct any errors. While the information has been prepared in good faith and with due care, no representations or warranties are made (express or implied) as to the accuracy, currency, completeness, suitability or otherwise of the information. Commercial Property Group, its officers, employees, subcontractors and agents shall not be liable (except to the extent that liability under statute or by operation of law cannot be excluded) to any person for any loss, liability, damage or expense arising directly or indirectly from or connected in any way with any use of or reliance on such information.



239 Rocky Point Road Ramsgate NSW 2217 P: 02 9546 3555 W: www.commercial.net.au